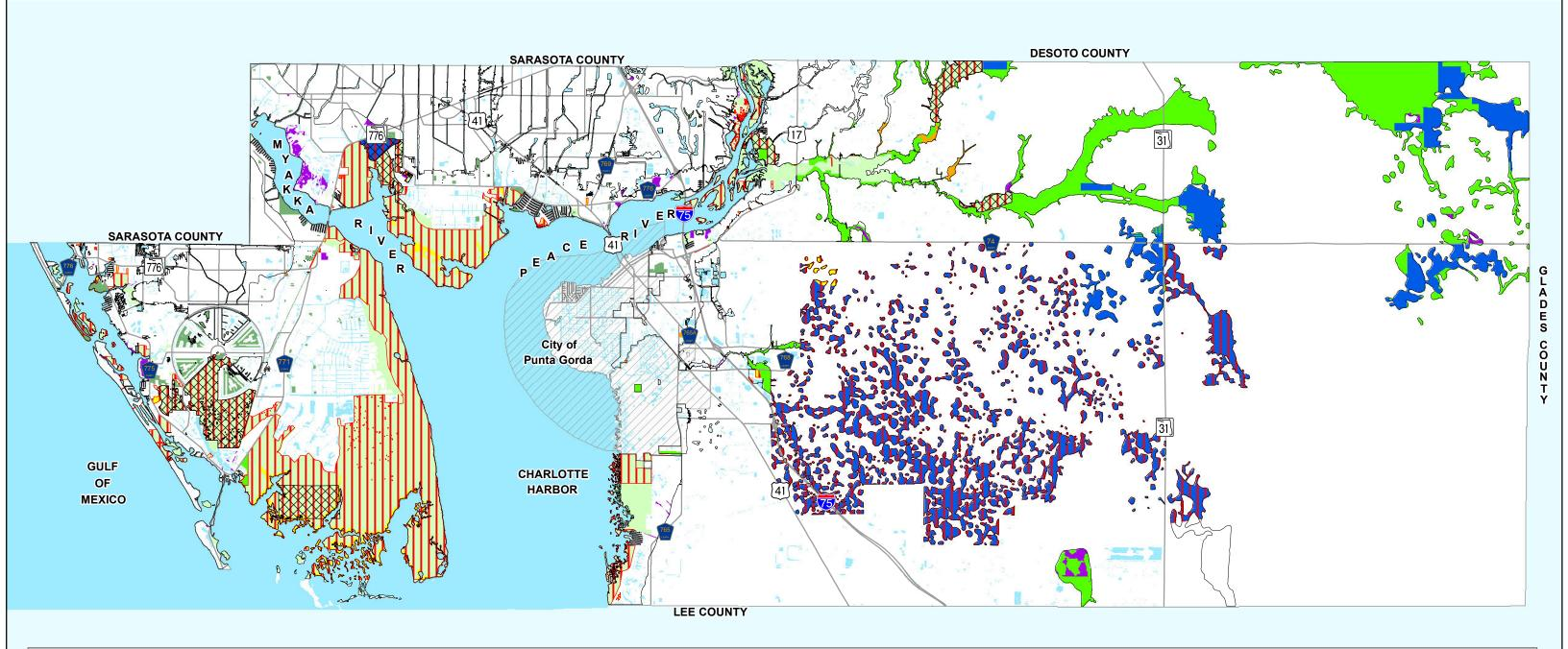
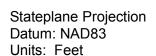


CHARLOTTE COUNTY

Open Space and Low Density Residential within the Special Flood Hazard Area







Source: Community Development, FEMA, Natural Resources

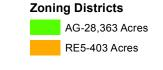
Metadata available upon request

Open Space = 63,438 Acres



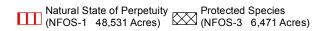
*That don't already fall under the selected FLU designations

Low Density Residential** = 28,766 Acres

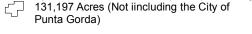


**That don't already fall under Open Space Designation

NFOS Credits = 55,002 Acres



Special Flood Hazard Area (SFHA) Boundary 131,197 Acres (Not iincluding the City of Punta Gorda)



NOTE: 38,993 Acres of SFHA fall outside of Open Space and Low Density Residential Designations



(Not To Scale)