NORTHERN PORTION OF SITE TO **REMAIN IN NATURAL STATE AND** HAVE NO ACCESS POINTS SECONDARY ENTRANCE FOUNTAINS, AND SIGNAGE TURN AROUND AND AMENITIES WITH **FUTURE ROPES** SIGNAGE COURSE ALONG EXISTING **VEGETATION** CONNECTION TO MILE SHADED SEATING SECONDARY OVERLOOK/ **BOARDWALK AREA** 10' WIDE HARD SURFACE MULTI-**PURPOSE TRAIL** AT 1.25 MILE LOOP OVERLOOK/ **BOARDWALK AREA** WITH ROCKING CHAIRS, BENCHES, AND SHADE STRUCTURE OPEN LAWN FOR PICNICS, FIELD **GAMES, AND ACTIVITIES** FISHING PIER/BOARDWALK TERTIARY ENTRANCE FOR PAVED PARKING LOT AND PEDESTRIANS AND CYCLISTS. **ROUNDABOUT FOR KAYAK/** EXISTING VEGETATION BUFFER TO REMAIN PADDLE BOARD DROP OFF STEEN SOFT SCAPE NATURE TRAIL WITH OVERLOOKS WITH SEATING AND SIGNAGE SMALL PLAYGROUND AREA WITH NATURE PLAY ELEMENTS VEGETATION / WETLANDS TO - ENTRANCE TO OFF-ROAD BIKE PRIMARY CIRCULATION CORNER. DIRECTE VIEWS INTO PARI SEATING, A SIGNAGE REQUIRED TO DIRECT AND WELCOM PAVER ENTRANCE INTO RESTROOM/ PARKING AREA PARK USER 1.25 MILE TRAIL TERTIARY ENTRANCE WITH PRIMARY ENTRANCE TO MYAKKA RIVER PARK OVERLOOK SEATING AREA WITH SIGNAGE GALLAGHER-BLVD EXISTING VEGETATION BUFFER TO REMAIN






















MYAKKA RIVER PARK PHASE 1 SITE DESIGN


INITIAL SITE ACCESS + RIVERFRONT CONNECTION

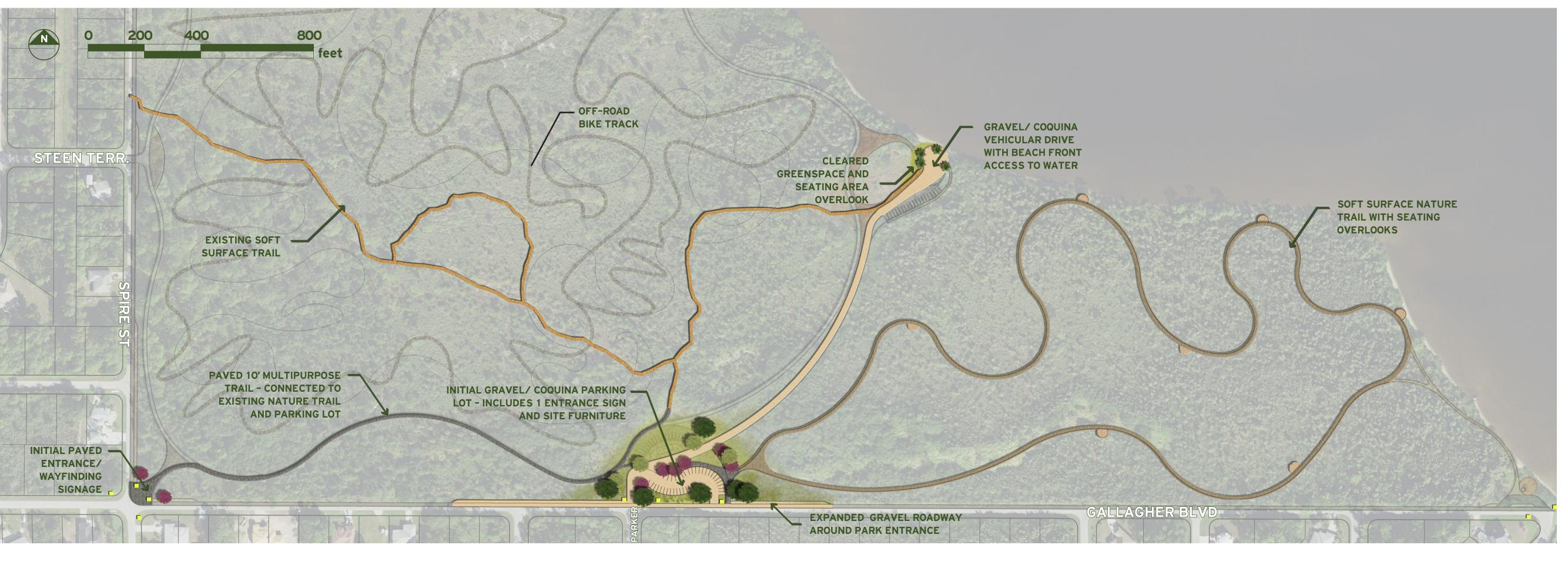


























MYAKKA RIVER PARK PHASE 1 SITE DESIGN

INITIAL SITE ACCESS + TRAIL OPTIONS











