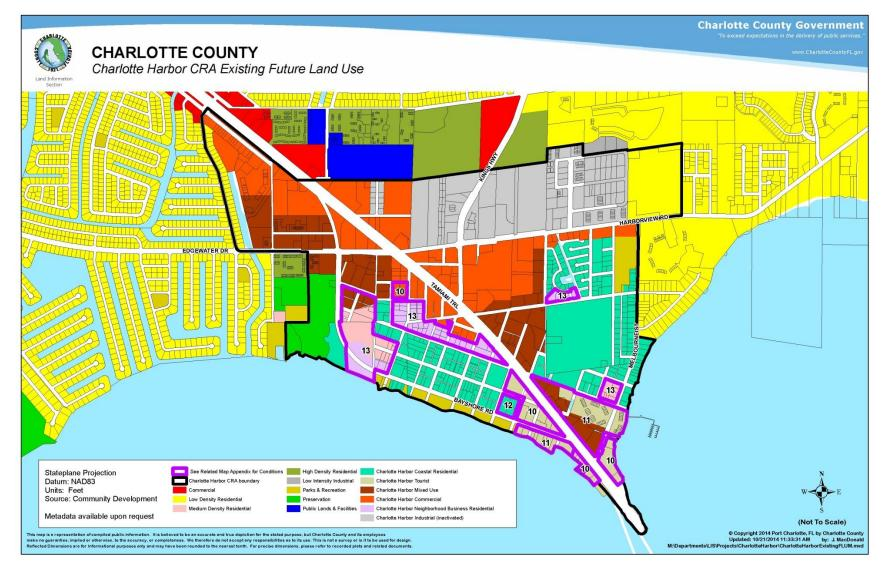
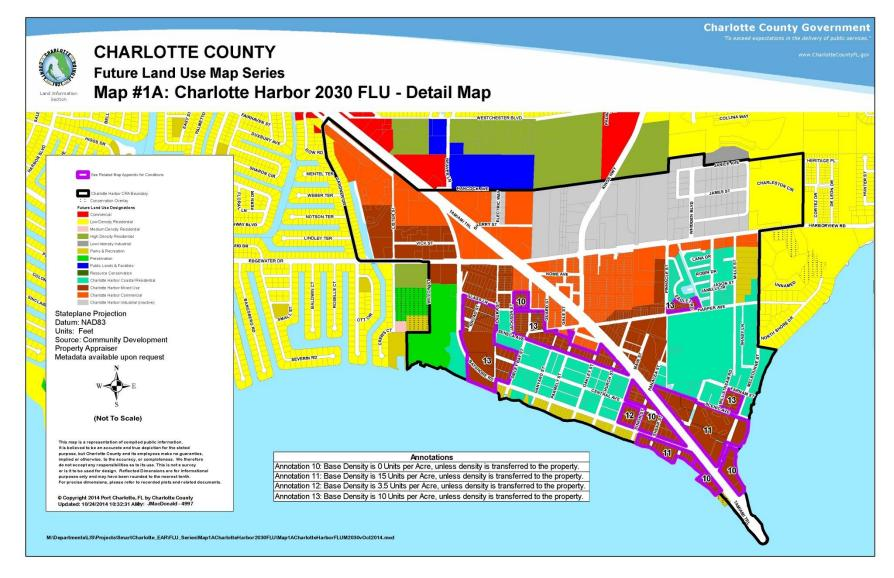
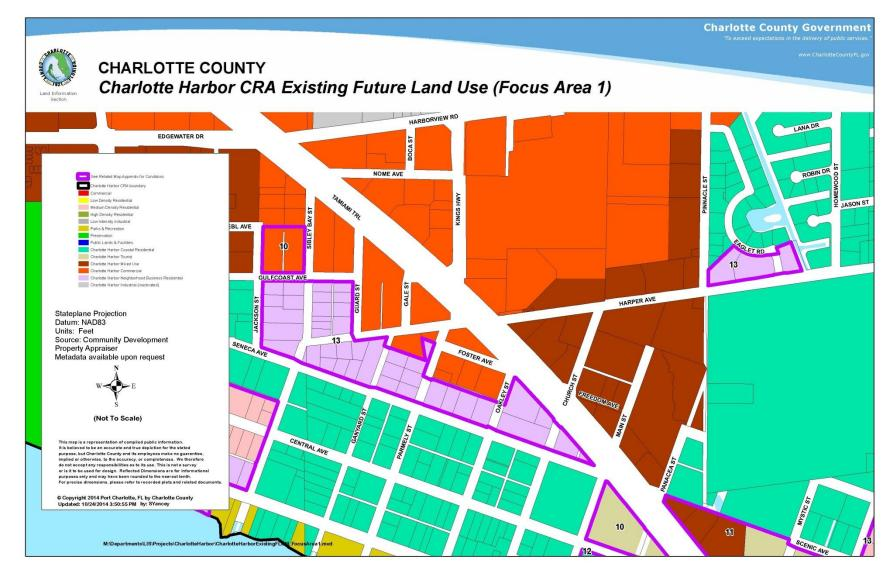
# EXISTING CHARLOTTE HARBOR FUTURE LAND USE MAP SHOWING AREAS OF PROPOSED CHANGE



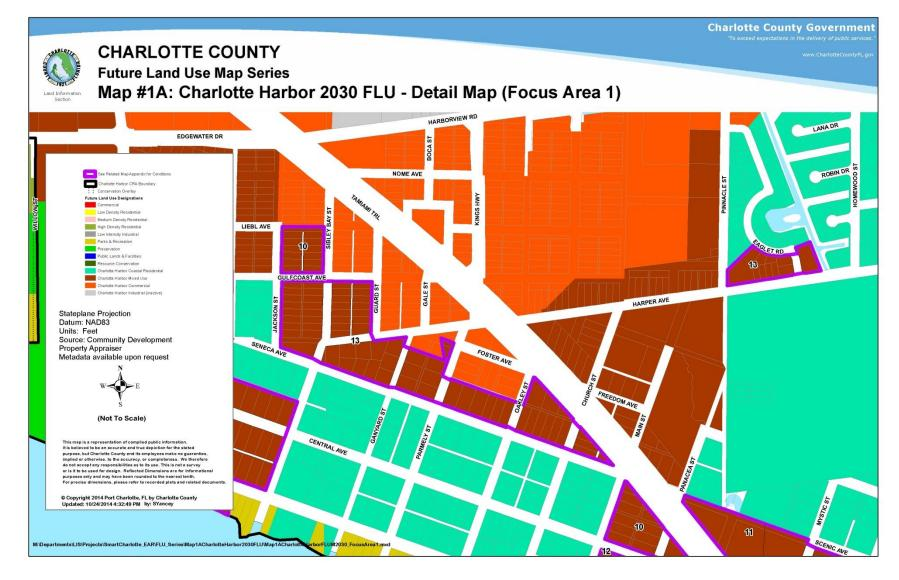
## PROPOSED CHARLOTTE HARBOR FUTURE LAND USE MAP (NEW FLUM SERIES MAP #1A) SHOWING AREAS OF PROPOSED CHANGE



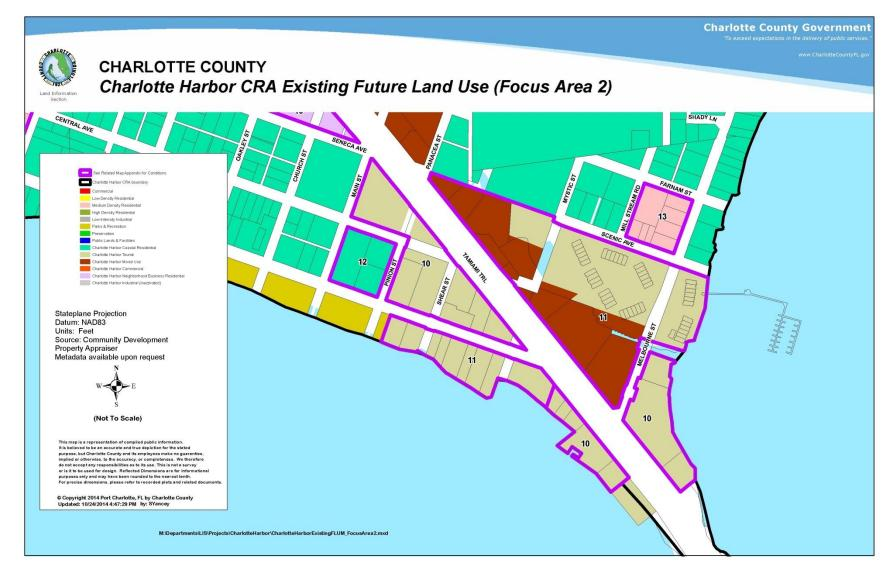
# EXISTING CHARLOTTE HARBOR FUTURE LAND USE MAP – FOCUS AREA 1 SHOWING AREAS OF PROPOSED CHANGE



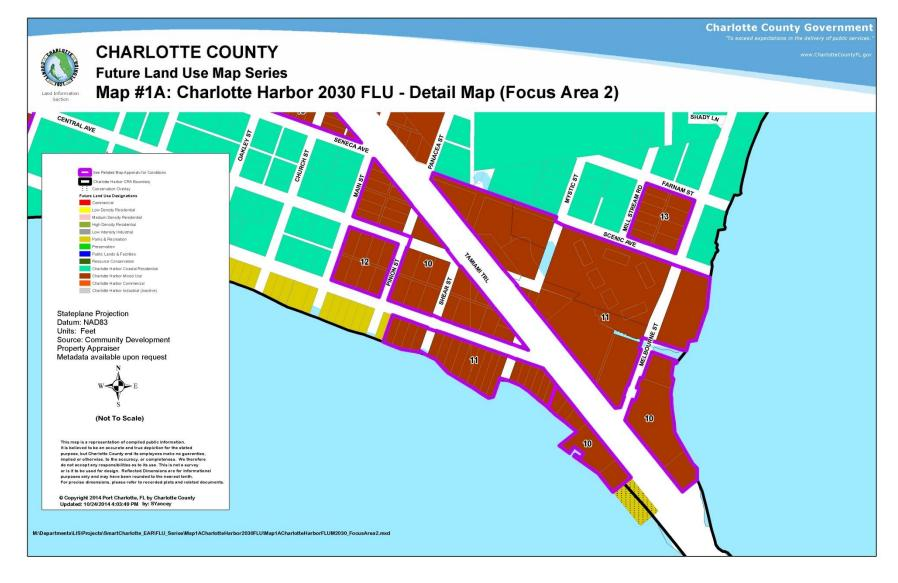
# PROPOSED CHARLOTTE HARBOR FUTURE LAND USE MAP – FOCUS AREA 1 SHOWING AREAS OF PROPOSED CHANGE



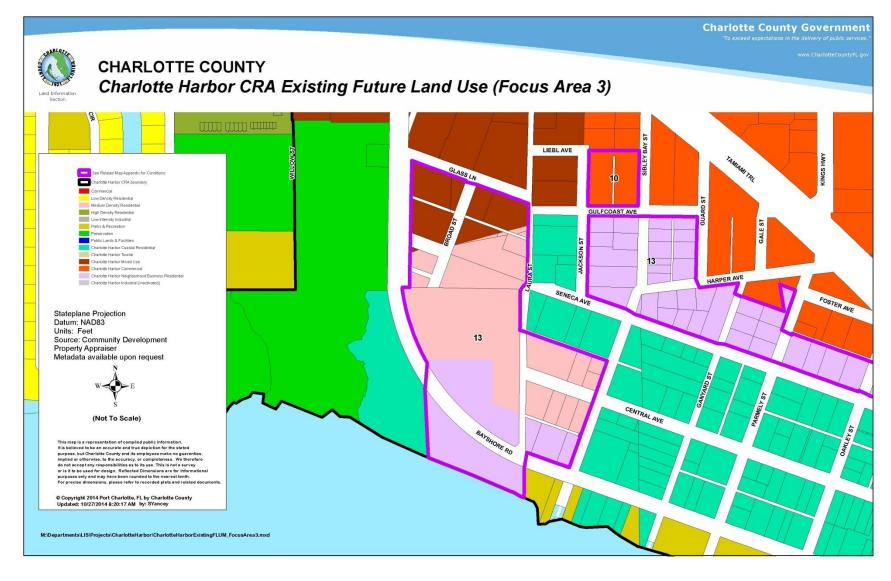
## EXISTING CHARLOTTE HARBOR FUTURE LAND USE MAP – FOCUS AREA 2 SHOWING AREAS OF PROPOSED CHANGE



# PROPOSED CHARLOTTE HARBOR FUTURE LAND USE MAP – FOCUS AREA 2 SHOWING AREAS OF PROPOSED CHANGE



## EXISTING CHARLOTTE HARBOR FUTURE LAND USE MAP – FOCUS AREA 3 SHOWING AREAS OF PROPOSED CHANGE



# PROPOSED CHARLOTTE HARBOR FUTURE LAND USE MAP – FOCUS AREA 3 SHOWING AREAS OF PROPOSED CHANGE

