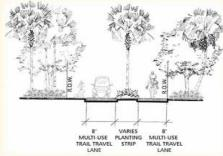
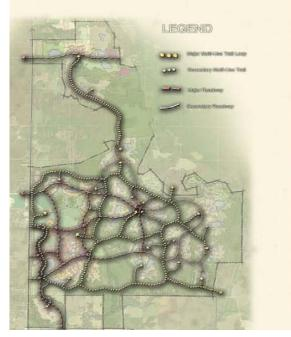
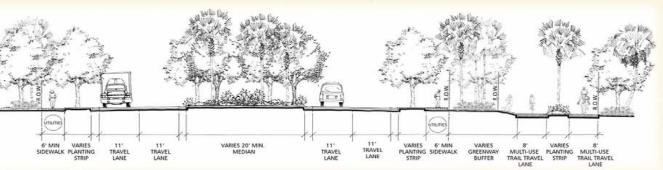
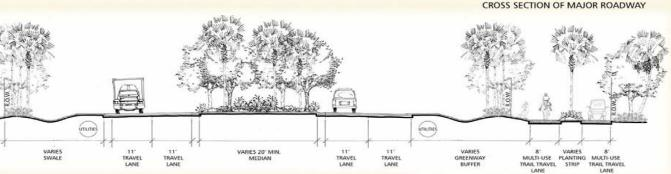
## Babcock Ranch Overlay District Map # 11D Transportation Cross Sections

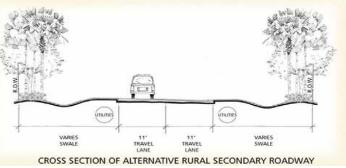


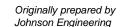












CROSS SECTION OF RURAL SECONDARY ROADWAY

Lee County portion of property is shown for illustrative purposes only, and will be addressed separately by Lee County and will not be adopted as part of the Charlotte County Plan

N.T.S.

This map is a representation of compiled public information. It is believed to be an accurate and true depiction for the stated purpose, but Charlotte County and its employees make no guaranties, implied or otherwise as to its use. This is not a survey or is it to be used for design.

